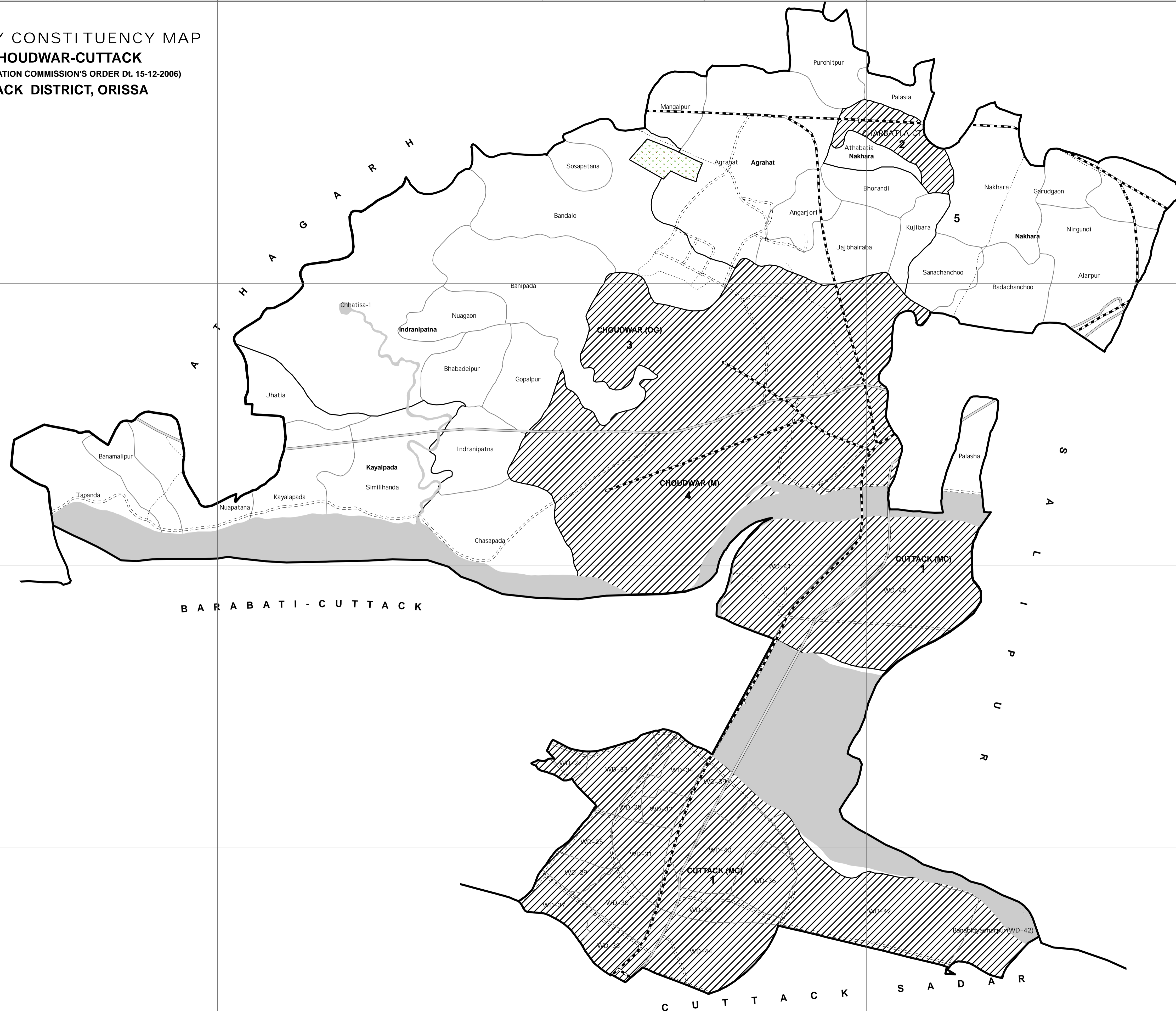












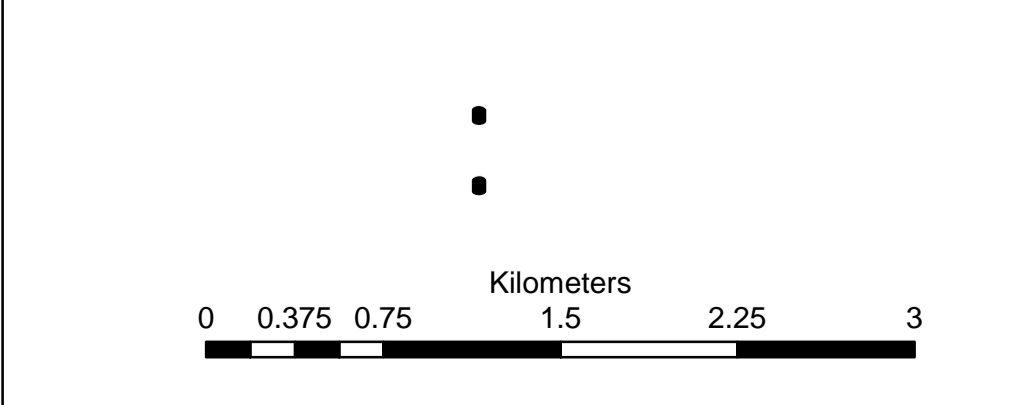


ASSEMBLY CONSTITUENCY MAP
91-CHOUDWAR-CUTTACK
 (AS PER DELIMITATION COMMISSION'S ORDER Dt. 15-12-2006)
CUTTACK DISTRICT, ORISSA



1-WARD NO. 25 , 27 TO 42 & 44,45
 OF CUTTACK (MC)
 2-CHARBATIA (CT)
 3-CHOUDWAR (OG)
 4-CHOUDWAR (M)
 5-TANGI-CHOUDWAR BLOCK (PART)

 BLOCK H.Q.	 ASSEMBLY BOUNDARY	 NATIONAL HIGHWAY
 MUNICIPALITY / NAC	 BLOCK BOUNDARY	 MAJOR ROADS
 FOREST	 G.P. BOUNDARY	 OTHER ROADS
 RIVER / RESERVOIR	 VILLAGE BOUNDARY	 RAILWAY



Sponsored by
CHIEF ELECTORAL OFFICER
 Orissa, Bhubaneswar

Orissa Remote Sensing Application Centre
 Dept. of Science and Technology
 Govt. of Orissa, Bhubaneswar